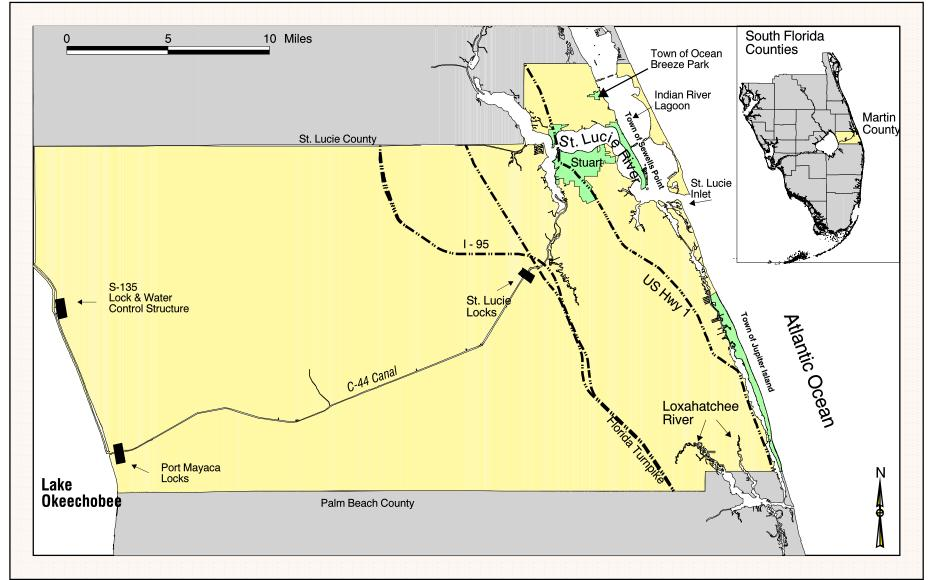
#### **Martin County**

AV Project: /data/gis/projects/gmd/manatee/manatee\_plan5bw.apr Plot Name: /data/gis/projects/plots/mpp\_figure\_1

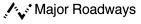
Figure 1



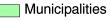


Declaring:
This Geographic Information System Map Product, received from Martin County
("COUNTY") in fulfillment of a polici recording requires provided: "as if
any open and in the policy of the pol

Growth Management Department Environmental Division

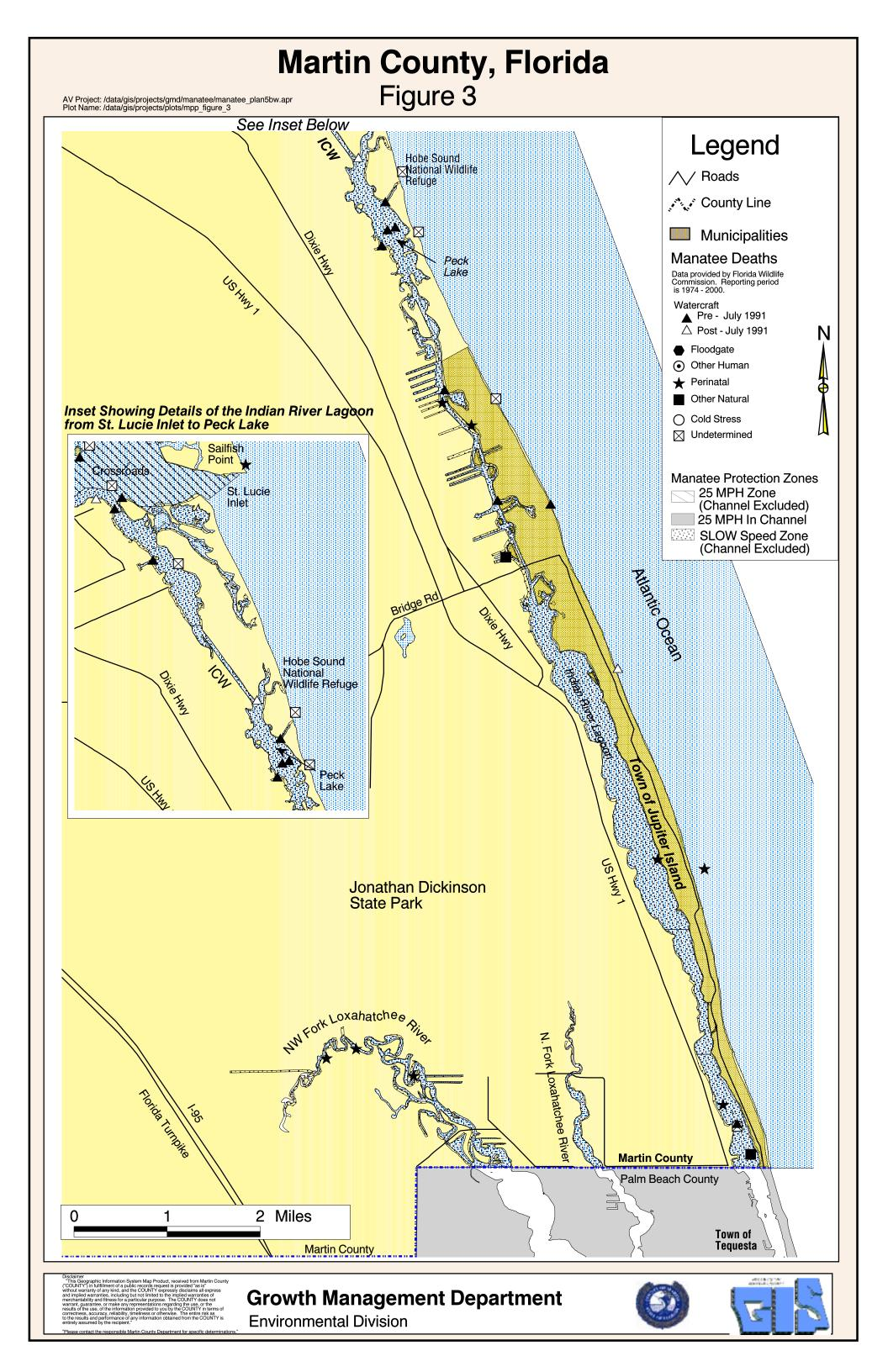


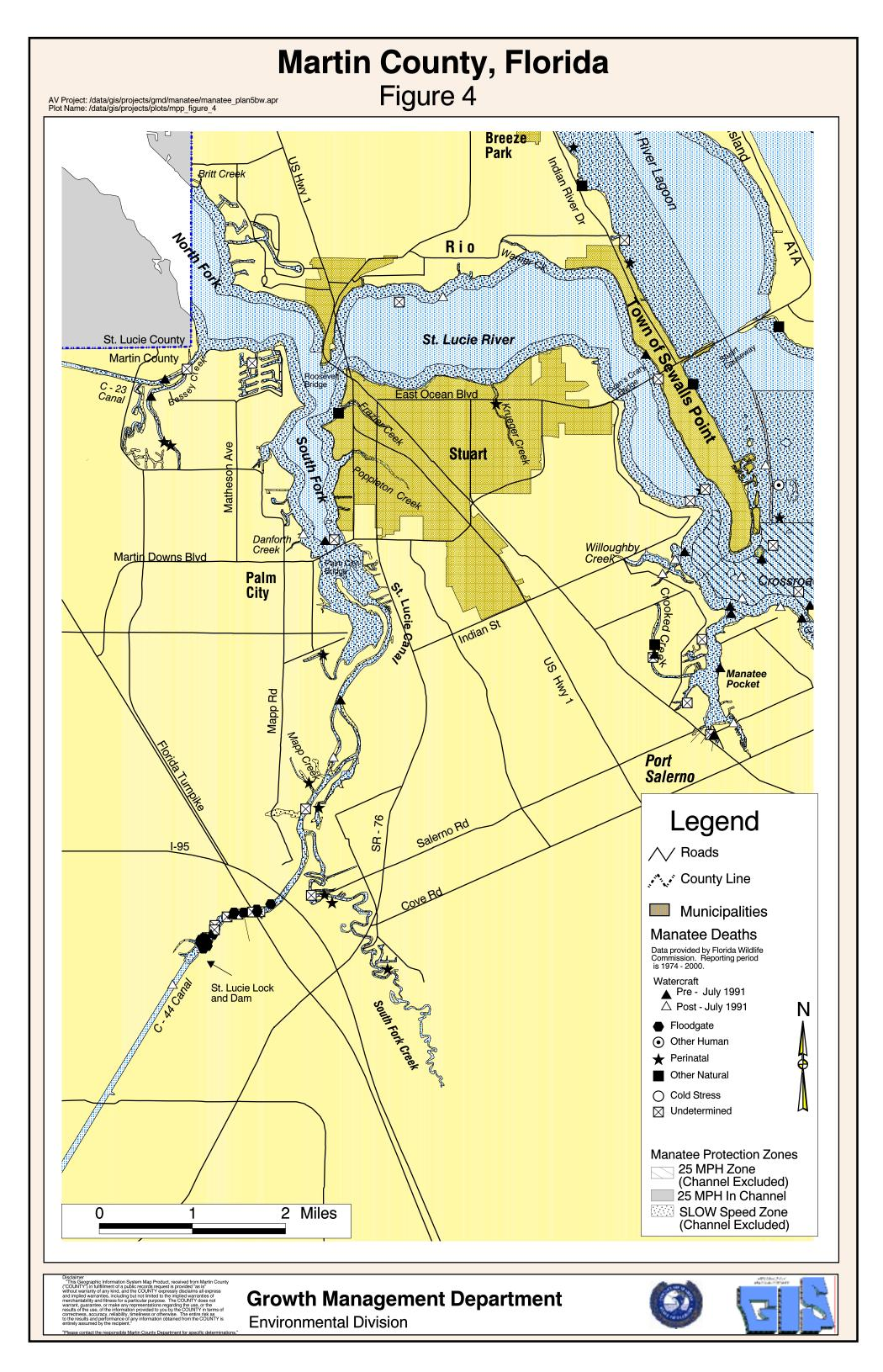


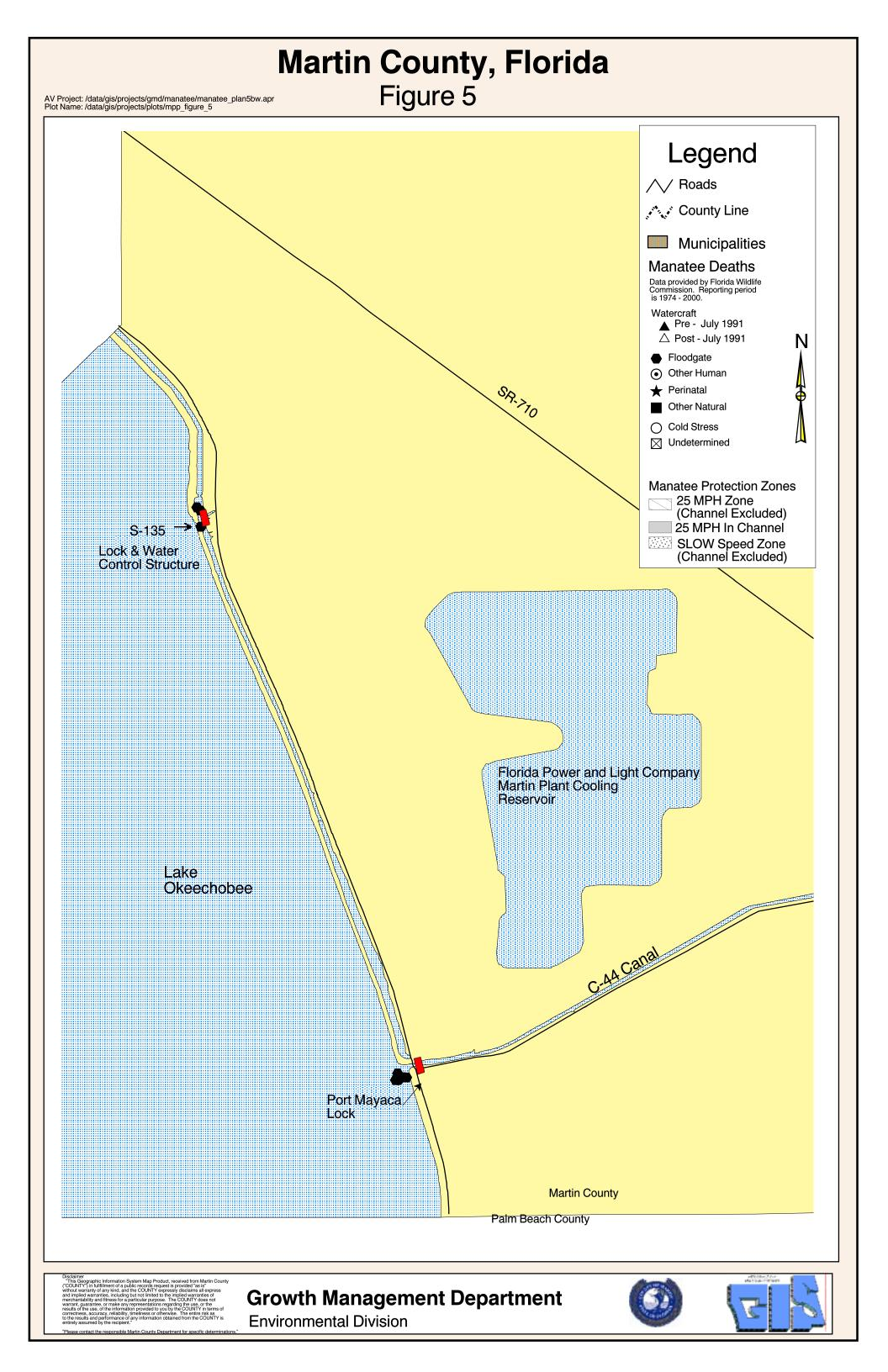




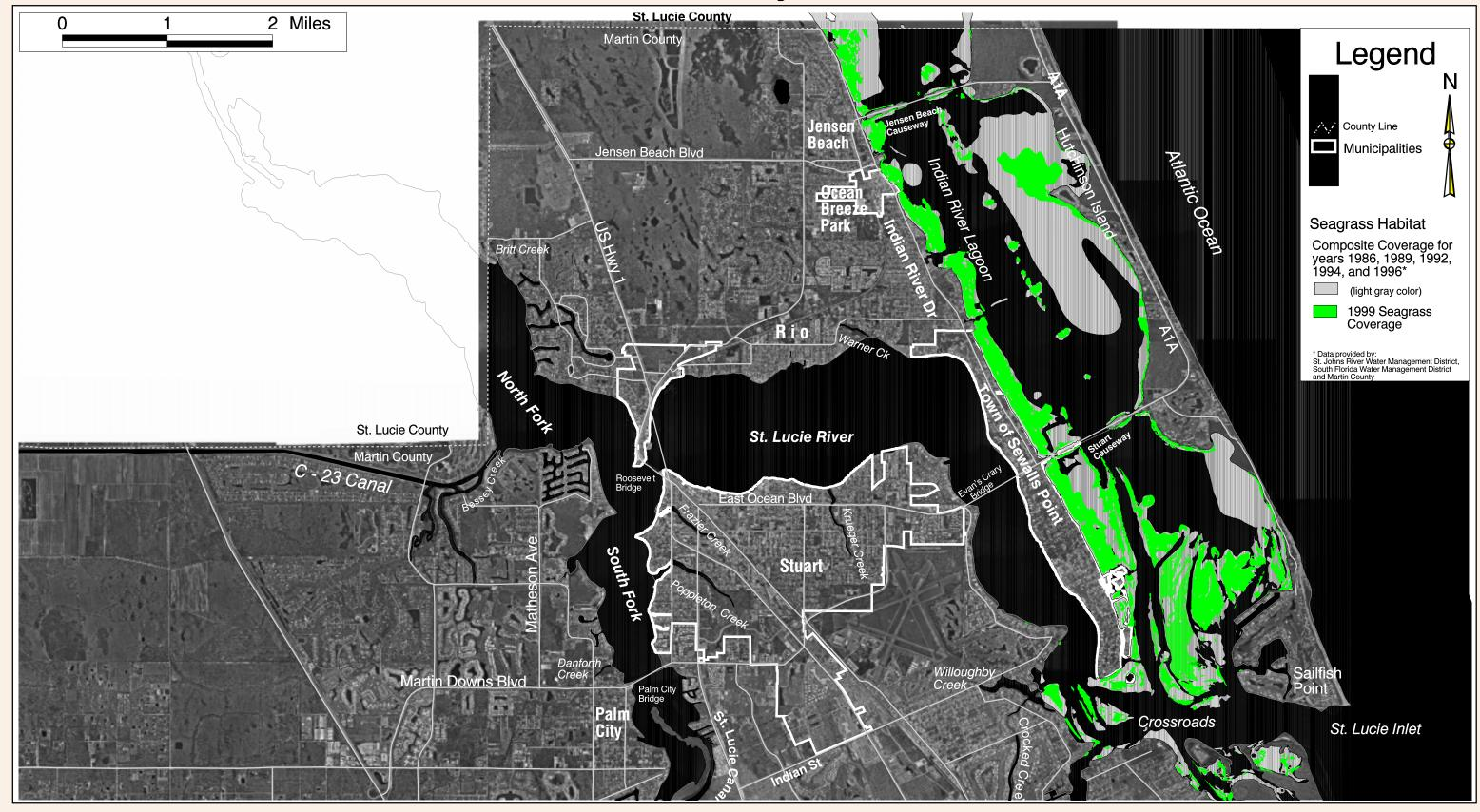
**Martin County, Florida** Figure 2 AV Project: /data/gis/projects/gmd/manatee/manatee\_plan5bw.apr Plot Name: /data/gis/projects/plots/mpp\_figure\_2 2 Miles St. Lucie County Martin County Beach Jensen Beach Blvd Ocean Breeze Park Legend /// Roads County Line Municipalities St. Lucie County St. Lucie River **Manatee Deaths** Data provided by Florida Wildlife Commission. Reporting period is 1974 - 2000. Watercraft ▲ Pre - July 1991 △ Post - July 1991 Floodgate Stuart Other Human Other Natural Ocld Stress Willoughby Creek Martin Downs Blvd Palm Manatee Protection Zones City 25 MPH Zone St. Lucie Inlet (Channel Excluded) 25 MPH In Channel SLOW Speed Zone (Channel Excluded) **Growth Management Department Environmental Division** 







### Martin County, Florida Figure 6





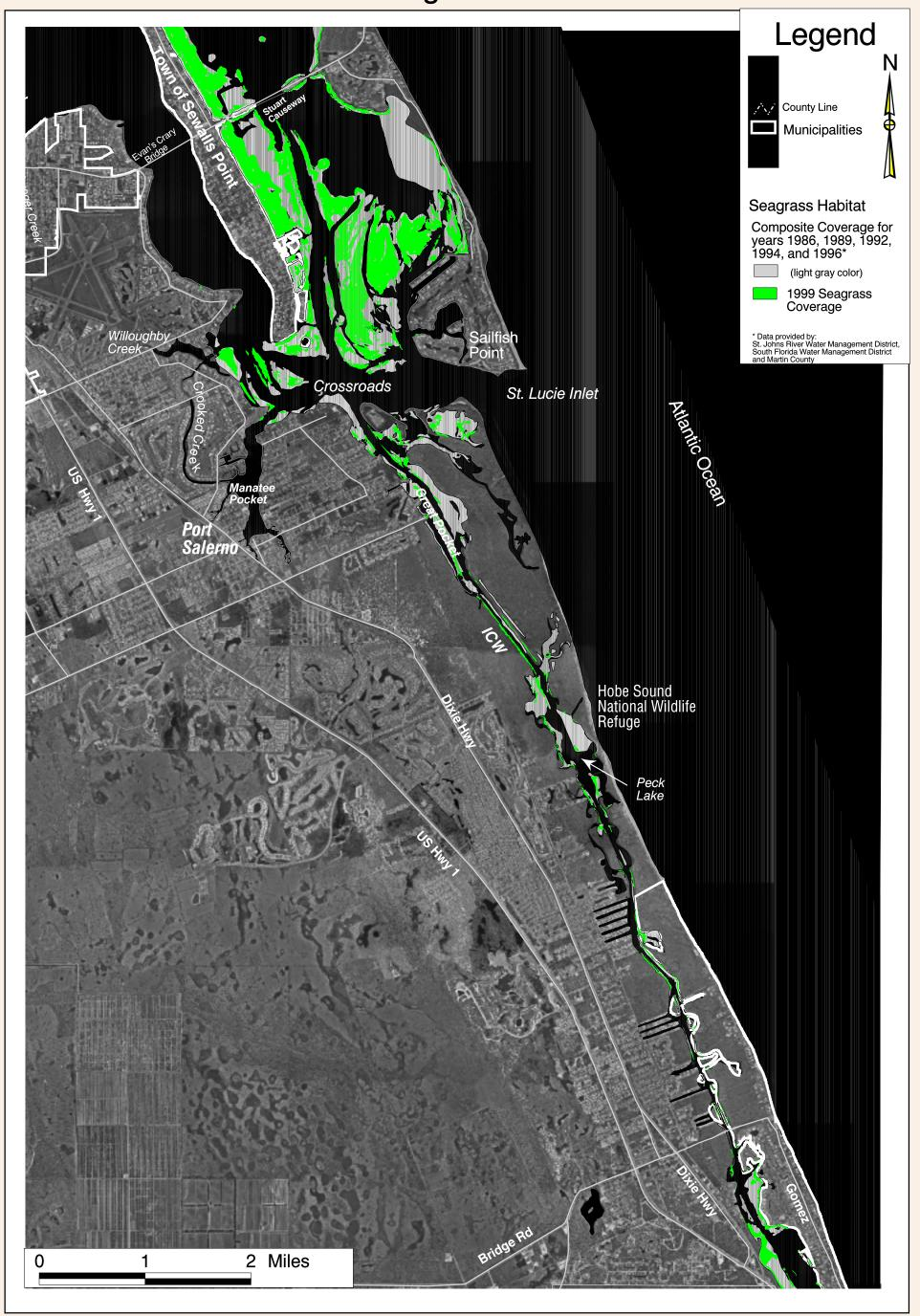
Study area image background from county wide 1995 orthophoto coverage.

Disclaimer
This Geographic Information System Map Product, received from Martin County
("COUNTY") in fulfillment of a public records request is provided "as is"
without warranty of any kind, and the COUNTY expressly disclaims all express
and implied warranties, including but not limited to the implied warranties of
merchantability and finess for a particular purpose. The COUNTY for some
rechantability of the second particular purpose. The COUNTY in terms of
correctness, accuracy, reliability, limitienses or otherwise. The entire risk as
to the results and performance of any information obtained from the COUNTY is
entirely assumed by the recipient."



## **Martin County, Florida**

Figure 7












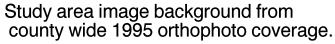
### Martin County, Florida

Figure 8



This Geographic Information System Map Product, received from Martin County ("COUNTY") in Itillifizent of a public records request is provided "as is" without warranty of any kind, and the COUNTY expressly disclaims all express and implied warranties, including but not limited to the implied warranties of merchantability and fitness for a particular purpose. The COUNTY does not warrant, guarantee, or make any representations regarding the use, or the results of the use, of the information provided to you by the COUNTY in terms of correctness, accuracy, reliability, limitienss or otherwise. The entire risk as to the results and performance of any information obtained from the COUNTY is entirely assumed by the recipient.









# **Martin County**

Figure 15

AV Project: /data/gis/projects/gmd/manatee/manatee\_plan5bw.apr Plot Name: /data/gis/projects/plots/mpp\_figure\_15

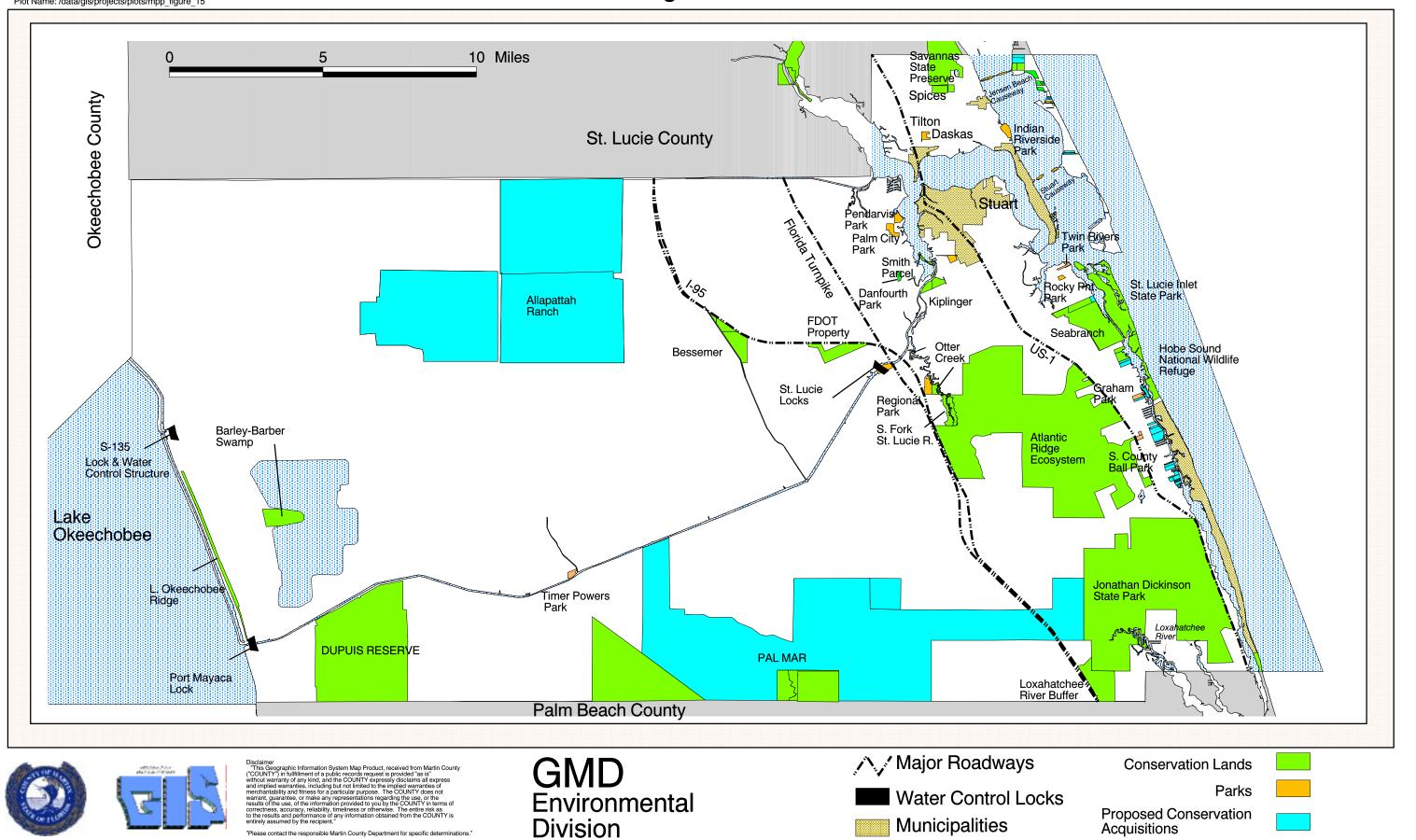


Figure 16 Martin County, Florida AV Project: /data/gis/projects/gmd/manatee/manatee\_plan5bw.apr Plot Name: /data/gis/projects/plots/mpp\_figure\_16 Legend St. Lucie County 2 Miles Martin County Marinas (See name key below)Boat Ramps ▲ Potential Marina Sites /\ / Major Roads Jensen **⊙**33 County Line Beach Jensen Beach Blvd Land Use - Potential Multi-family Use General or Light Ocean Commercial Breeze High Density Residential Park Medium Density Britt Creek Residential General Waterfront Incorporated Residential Rio St. Lucie River St. Lucie County Martin County C - 23 Canal East Ocean Blvd Danfort Willoughby Creek Sailfish Martin Downs Blvd Point **Palm** Crossroads City St. Lucie Inlet Indian St Manatee Marina / Boat Ramp Name SUNDANCE MARINA HARBOR INN DOCKS 33 NEW WAVE RUNNERS 48 JUPITER ISLAND CLUB MARINA 63 FOX RUN BOAT RAMP 64 OAK RIDGE BOAT RAMP 26 HINCKLEY BOATYARD 27 PIRATES COVE MARINA 49 JOHNATHAN DICKINSON STATE PARK BOAT RAMP 50 STUART YACHT SALES ANCHOR'S AWEIGH MARINA OUTRIGGER HARBOR MARINA 10 NORTHSIDE MARINE SERVICES 11 WATERSIDE PLACE DOCKS 18 WHITICAR BOAT WORKS 34 OUTBOARD MARINE CORP 35 SHEPARD PARK RAMP 41 SEAGATE MARINA LEIGHTON PARK RAMP SANDSPRIT PARK RAMP A&J BOATWORKS

MANATEE MARINA 12 SOUTHPORT ANCHORAGE 13 TREASURE COAST BOATING 36 BROWARD STREET RAMP 37 MARRIOTT MARINA STEVE LAZARUS YACHTS O STELLA MARINE 43 LOST RIVER MARINE PHIPPS PARK RAMP 21 RIVERWATCH MARINA 22 SAILFISH MARINA 44 AMERICAN CUSTOM YACHTS 51 STEVE LAZARUS YACHT SALES 45 JIMMY GRAHAM PARK RAMP 52 THE ALLIED MARINE GROUP

MAR-TECH YACHT FITTERS

32 JENSEN BEACH CAUSEWAY

JUPITER HILLS LIGHTHOUSE

MARINA

46 PILOTS COVE DOCKS

PELICAN BAY YACHT CLUB

47 MARINA BAY DOCKS

53 STUART HARBOR DOCKAGE

Locations preceded with a "P" indicate potential marina sites

ST LUCIE MARINE

Division

14 FREEDOM MARINE

23 FINEST KIND MARINA 24 MARINER CAY MARINA

