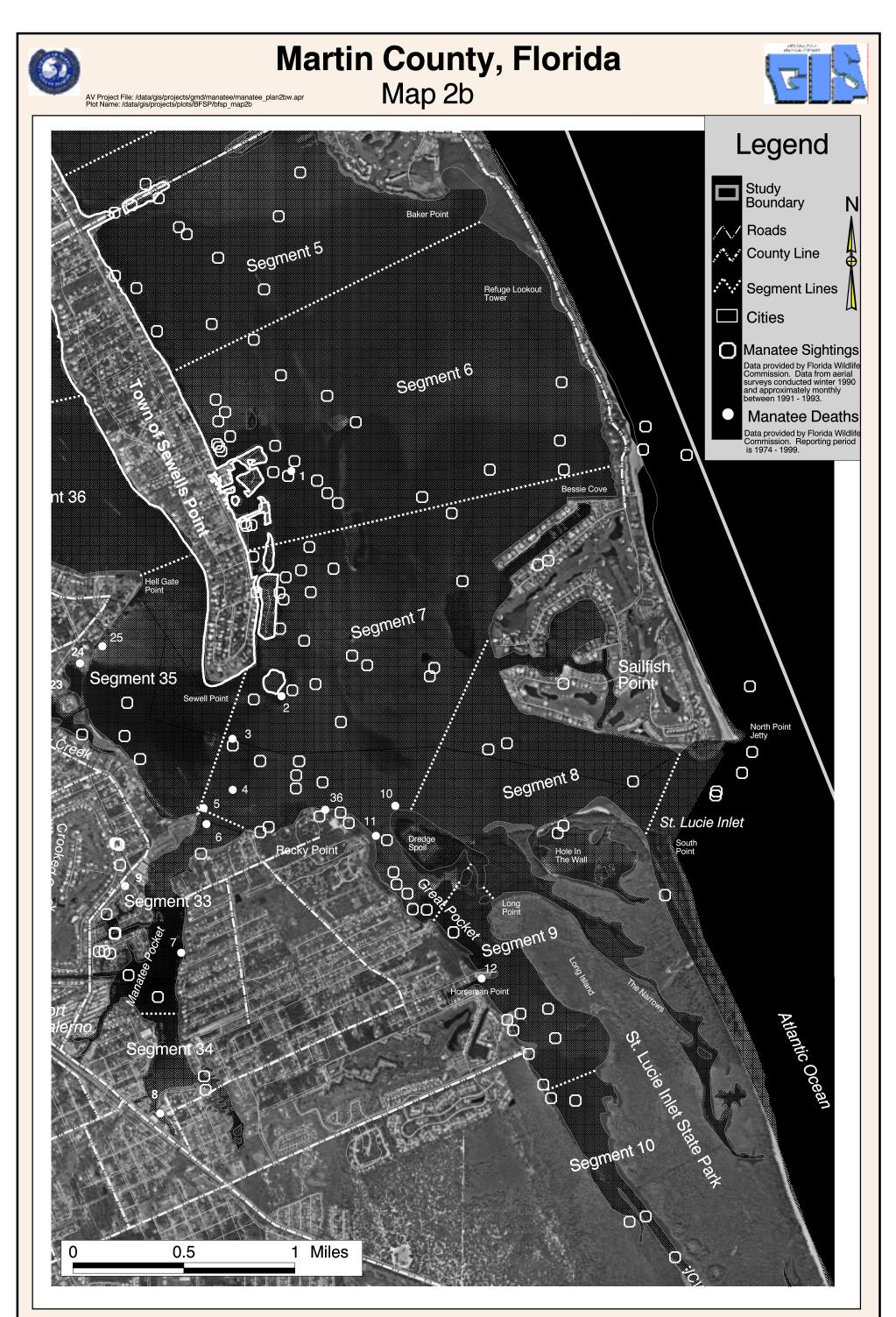


Discalling reading applic Information System Mag Product, received from Martin County "This Geographic Information System Mag Product, received fas is " without waranty of any kind, and the OOUNT* expressly violations all express without waranty is any kind, and the OOUNT* expressly product and the proamendmetability and times for gap activation to the Martin CoUNTY does not warant, guarantee, or make any representations regarding the use of the results of the use, of the information provided to you by the COUNTY in terms of correctness, accuracy, reliability timeliness or otherwise. The entitie risk as to the results and performance of any information obtained from the COUNTY is entirely assumed by the recipient".



"Please contact the responsible Martin County Department for specific determinations."



duct, received from Martin County uest is provided "as is"





Uncomment "This Geographic Information System Map Product, received from Martin County "COUNTY") in fullfillment of a public records request is provided "as is"





eived from Martin County



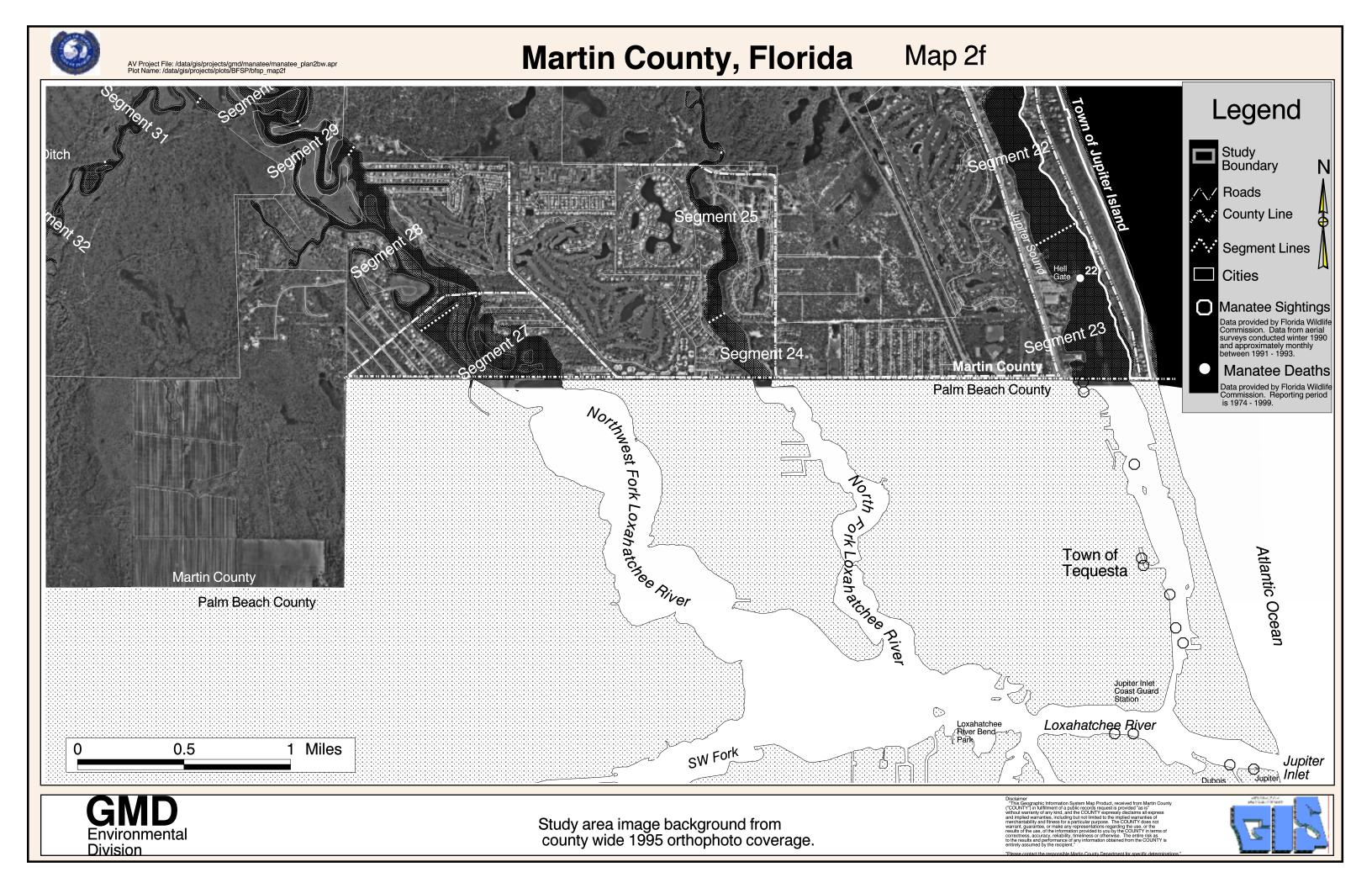


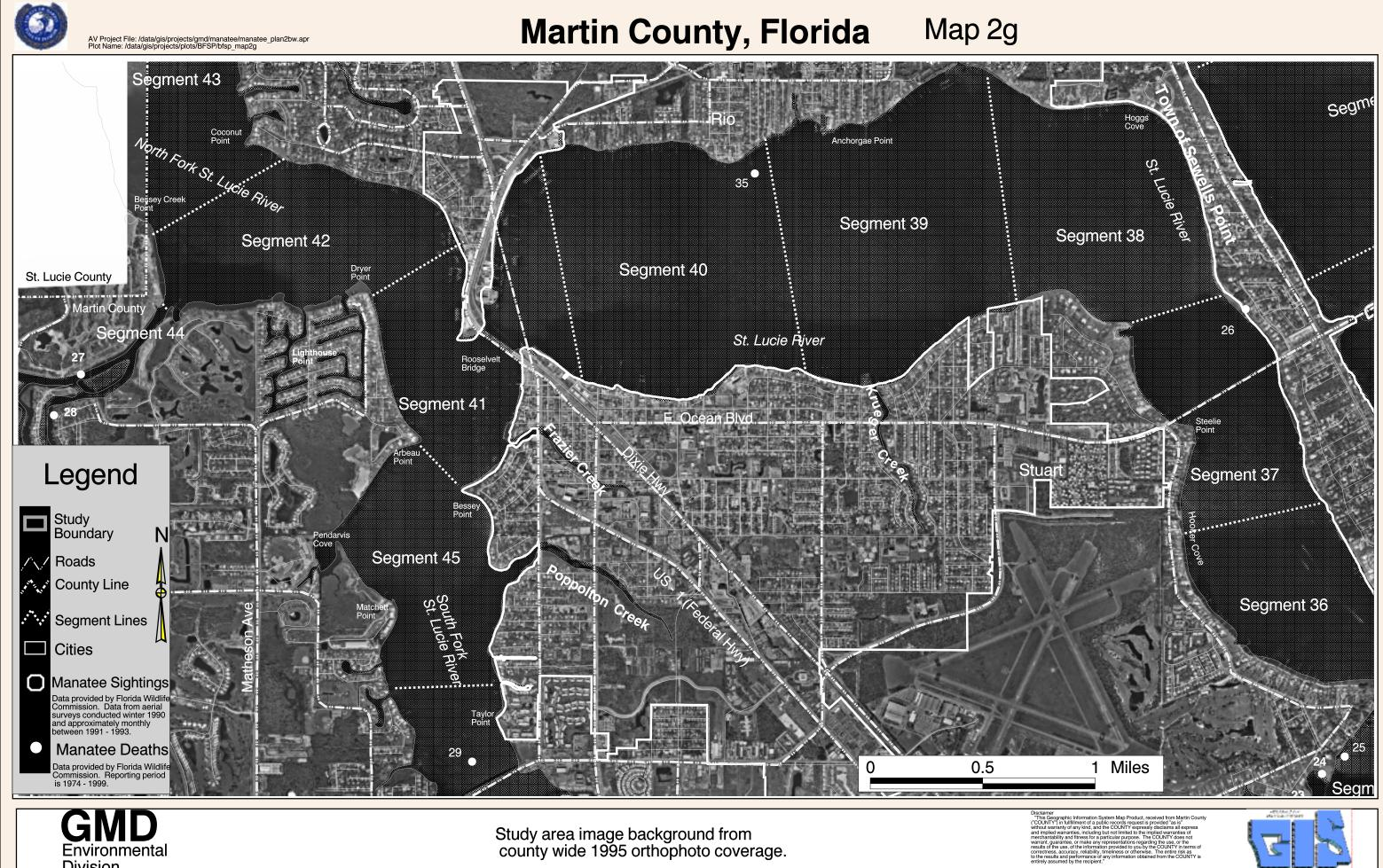
Disclaring the provided the product, received from Martin County This Geographic Information System Mag Product, received from Martin County (COUNTY) in fulfilliment of a public records request is provided as is⁴ mithout warranty of any link, and the COUNTY expressly violations as appress without warranty and the county of the COUNTY expression of the test and characteristic for galaxies and the COUNTY expression of the test warrant, galaxies of the particular project mithouts and the county warrant, galaxies or make any project mithouts and the COUNTY in terms of correctness, accuracy, reliability limeliness or otherwise. The entire risk as to the results and performance of any information obtained from the COUNTY is entirely assumed by the recipient.



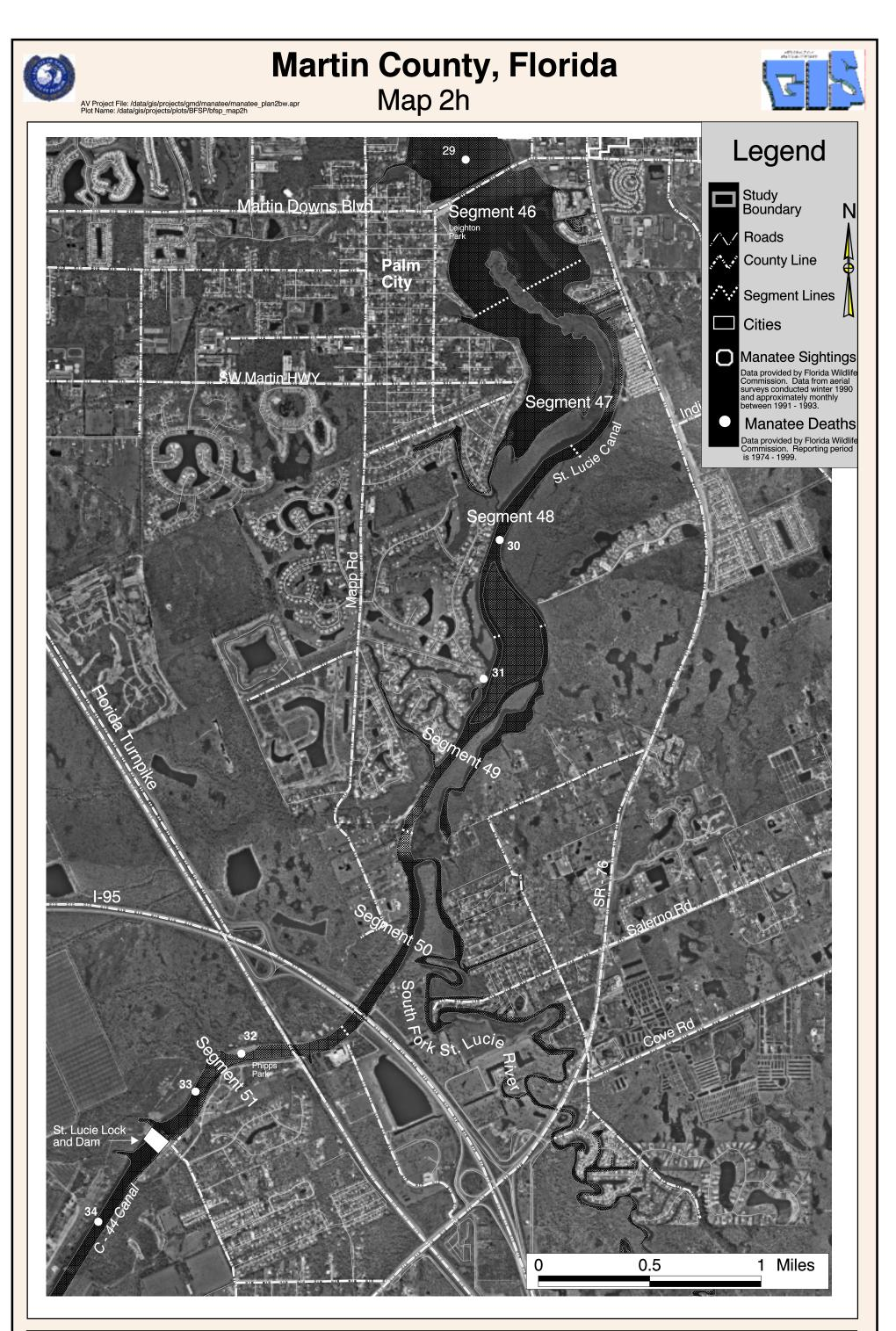
Study area image background from county wide 1995 orthophoto coverage.

"Please contact the responsible Martin County Department for specific determinations."





Division



Disclaimer "This Geographic Information System Map Product, received from Martin County ("COUNTY") in fulfilliment of a public records request is provided "as is" without wargaptus of any kind and the COUNTY approach."



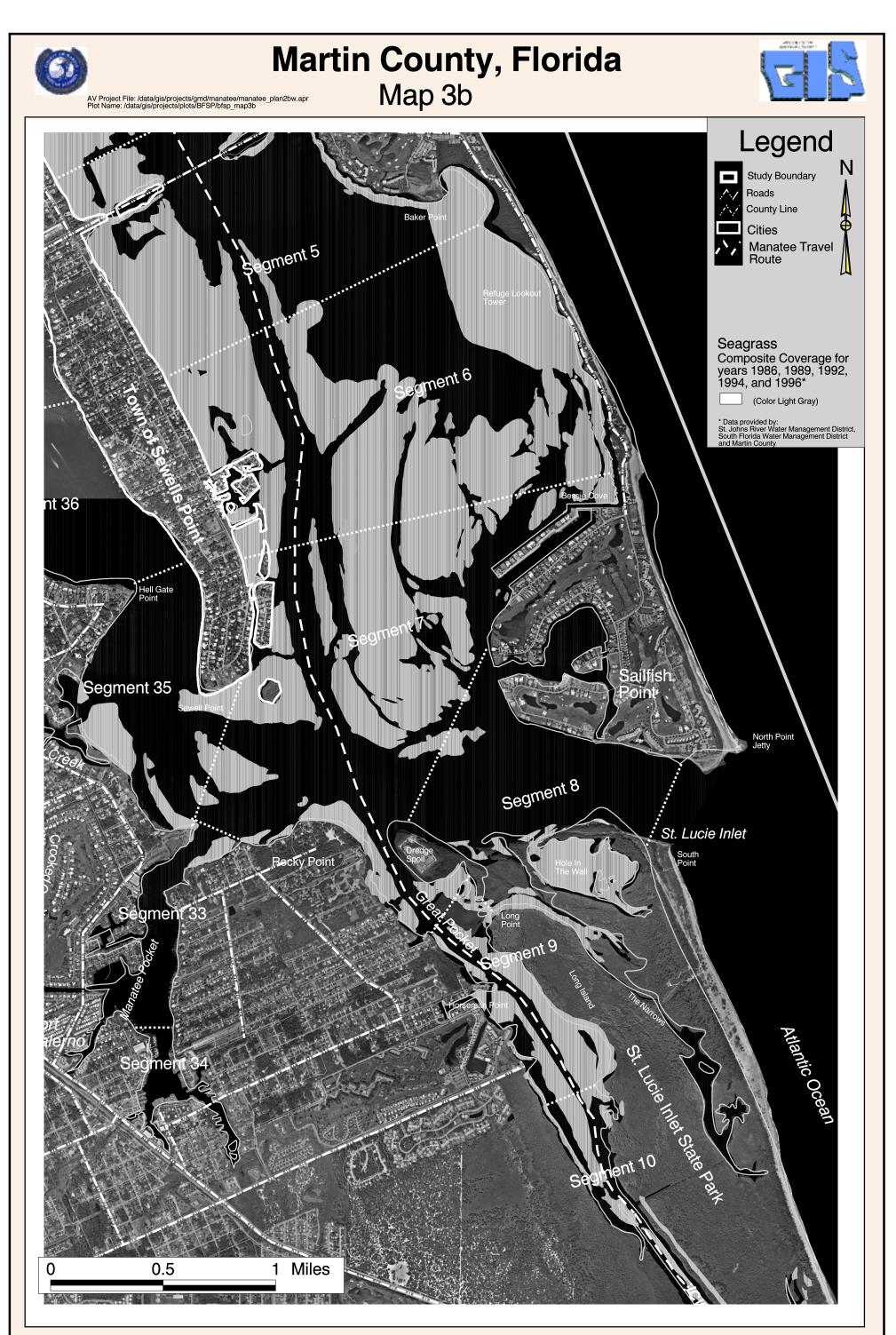
ounty Department fo



Discalling reading applic Information System Mag Product, received from Martin County "This Geographic Information System Mag Product, received fas is " without waranty of any kind, and the OOUNT* expressly violations all express without waranty is any kind, and the OOUNT* expressly product and the proamendmetability and times for gap activation to the Martin CoUNTY does not warant, guarantee, or make any representations regarding the use of the results of the use, of the information provided to you by the COUNTY in terms of correctness, accuracy, reliability timeliness or otherwise. The entitie risk as to the results and performance of any information obtained from the COUNTY is entirely assumed by the recipient".

unty Department fo









, sographic Information System Map Product, received from Martin County Y") in fullfillment of a public records request is provided "as is"





eived from Martin County





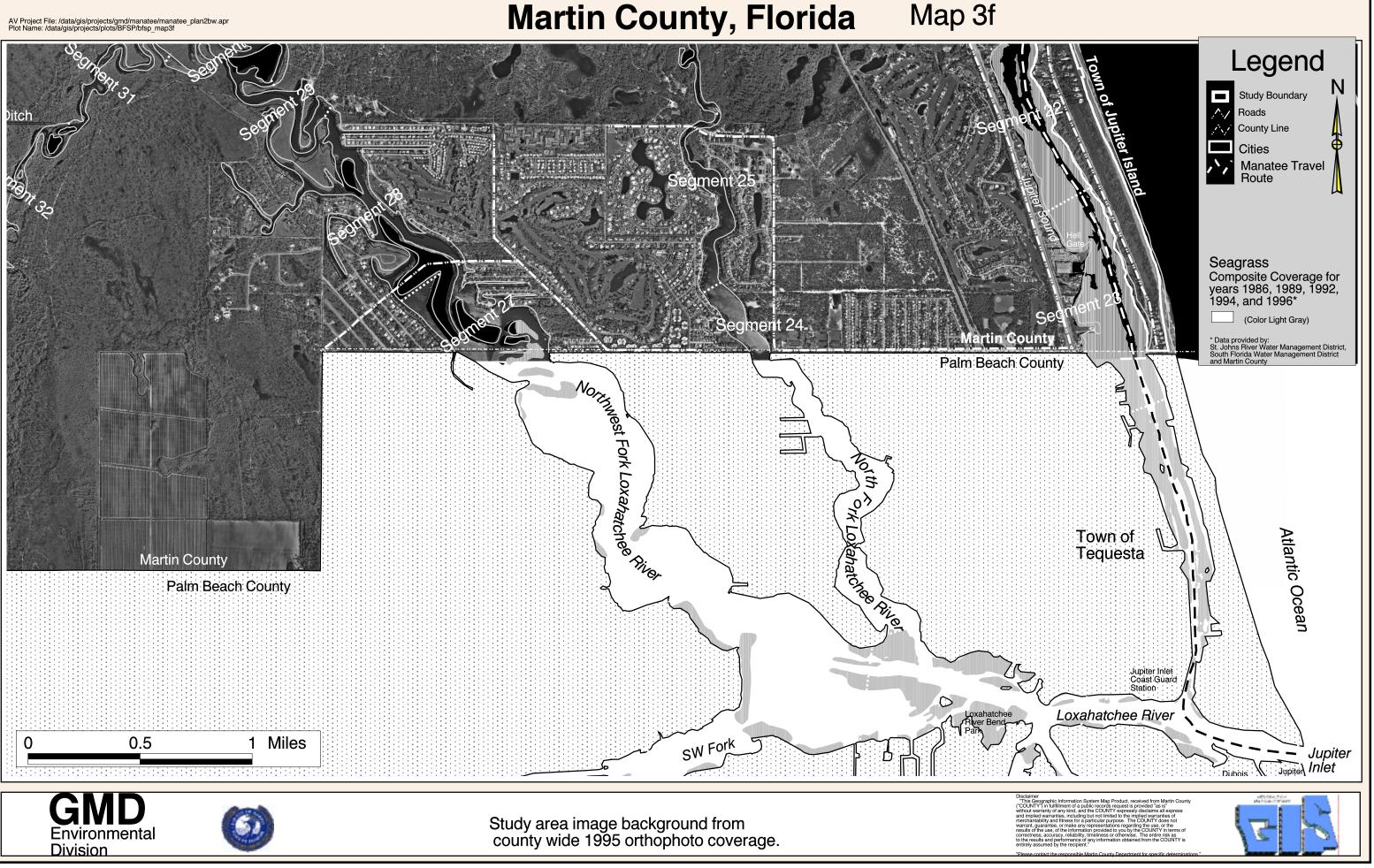
Distance of the second second



Study area image background from county wide 1995 orthophoto coverage.

"Please contact the responsible Martin County Department for specific determinations."

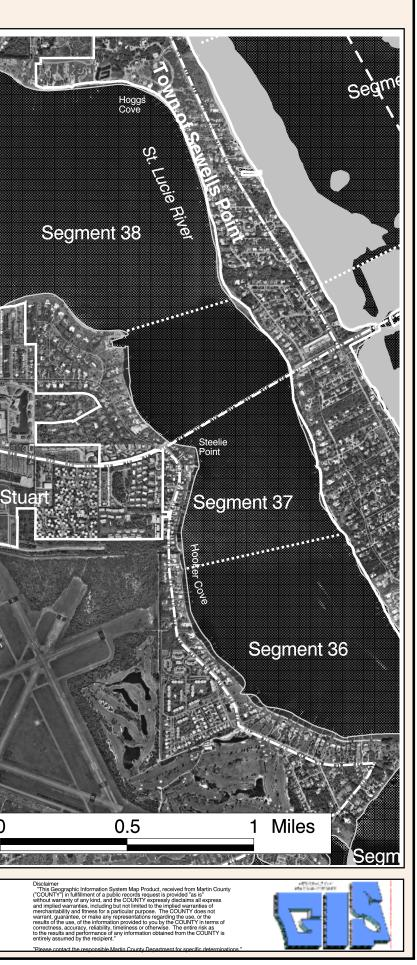
Martin County, Florida



Martin County, Florida Map 3g AV Project File: /data/gis/projects/gmd/manatee/manatee_plan2bw.apr Plot Name: /data/gis/projects/plots/BFSP/bfsp map3g Segment 43 North Fork St. Lucie River Cocor Point Anchorgae Point Segment 39 Segment 42 Fresh Water Attractent Segment 40 St. Lucie County Martin Countv St. Lucie River Rooselvel Bridge Segment 41 F Ocean Blvd Legend Ν Poin Study Boundary Roads Segment 45 County Line Cities Manatee Travel Route Riv <u>jē</u> Seagrass Composite Coverage for years 1986, 1989, 1992, 1994, and 1996* Taylor Point (Color Light Gray) n * Data provided by: St. Johns River Water Management District, South Florida Water Management District and Martin County







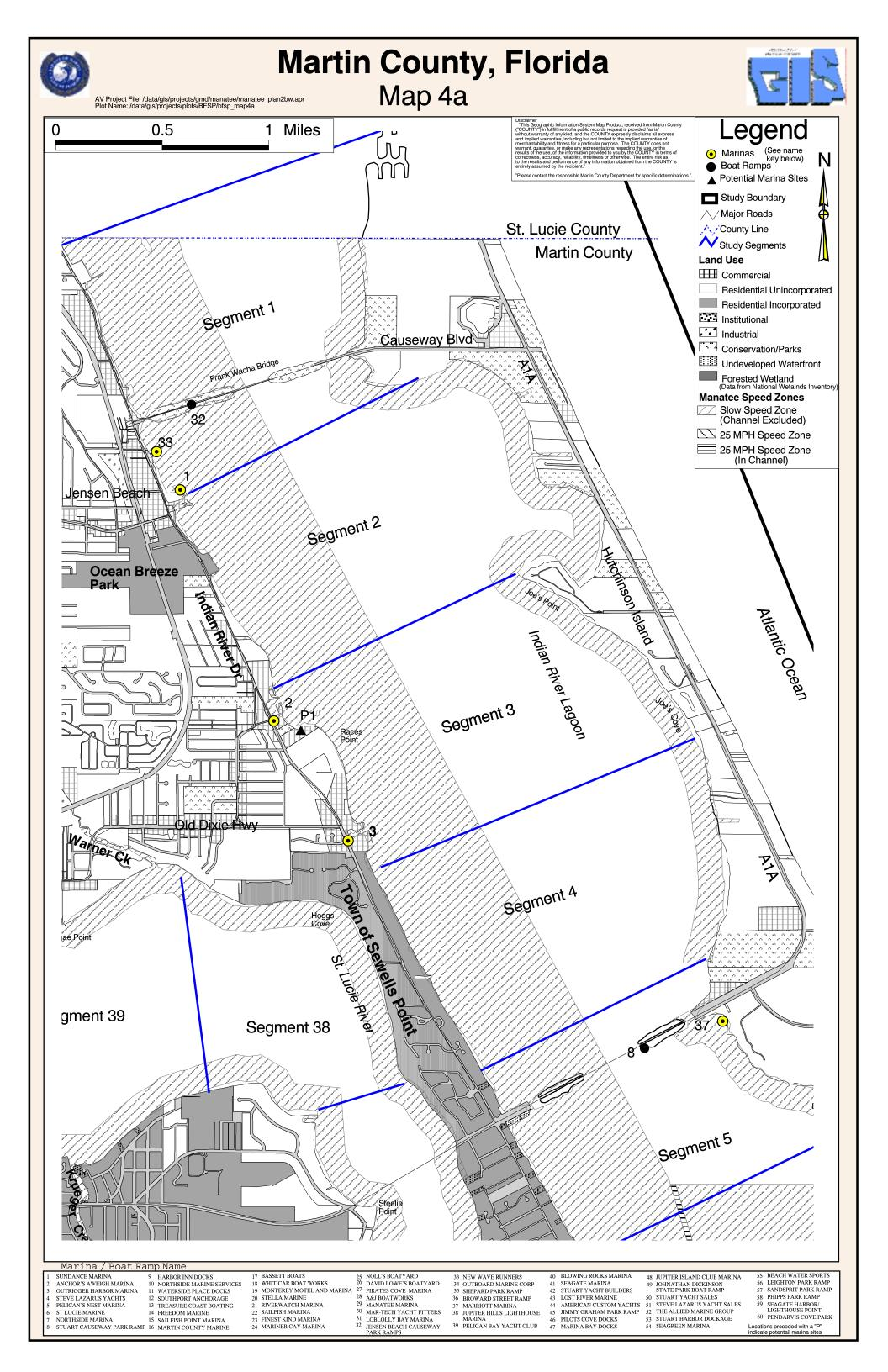


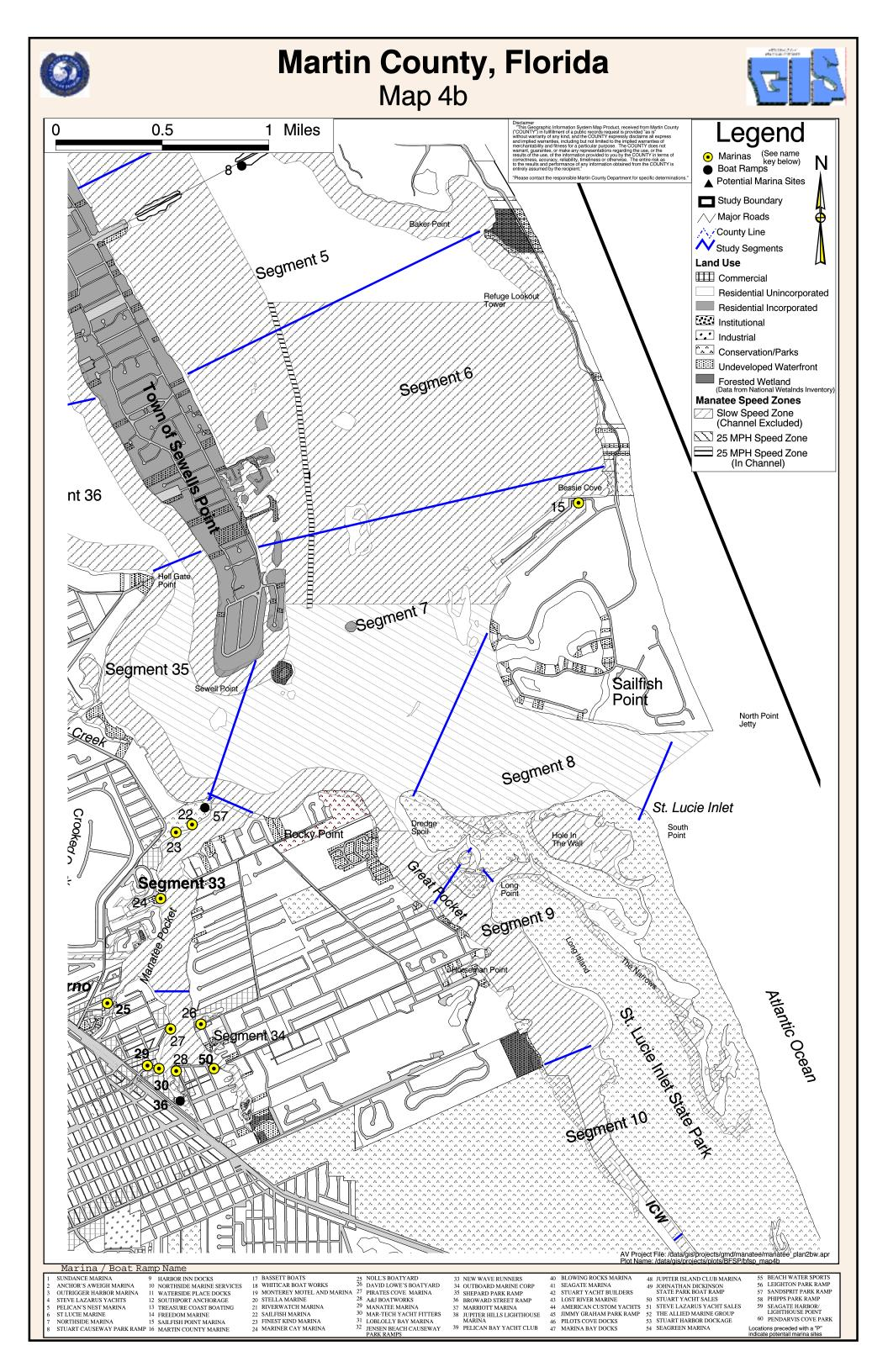
AV Project File: manatee_plan2bw.apr Plot Name: /data/gis/projects/plots/bfsp_map3h

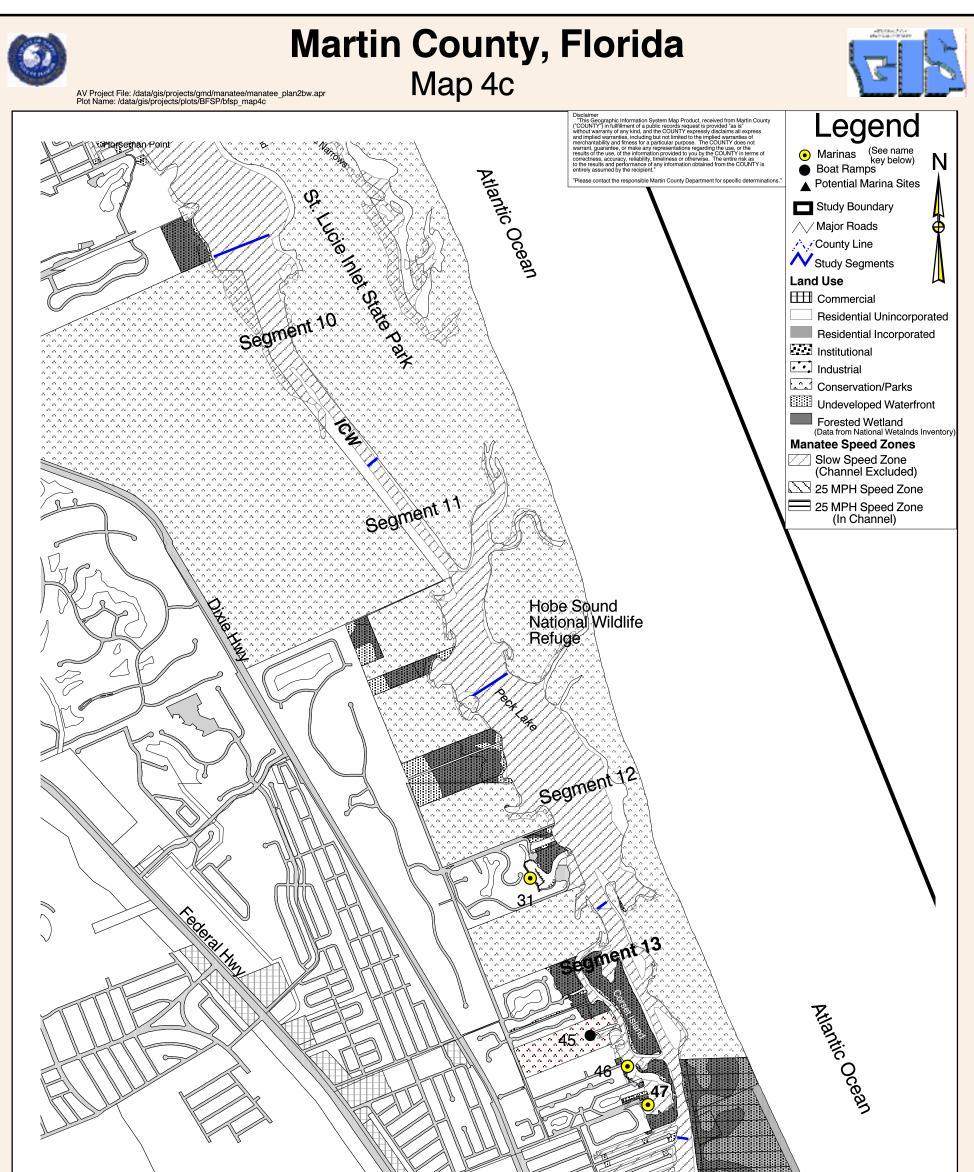
Disclaimer "This Geographic Information System Map Product, received from Martin County ("COUNTY") in fulfillment of a public records request is provided "as is" without warranty of any kind, and the COUNTY expressly disclaims all express Itiliment of a public records request is provided "as is" if any kind, and the COUNTY expressly disclaims all express nties, including but not limited to the implied warranties of d fitness for a particular purpose. The COUNTY does not e, or make any representations regarding the use, or the of the information provided to you by the COUNTY in terms of nach, immediate or otherwise. The entire risk as but her recipient." ility and fith varrant, guar esults of the



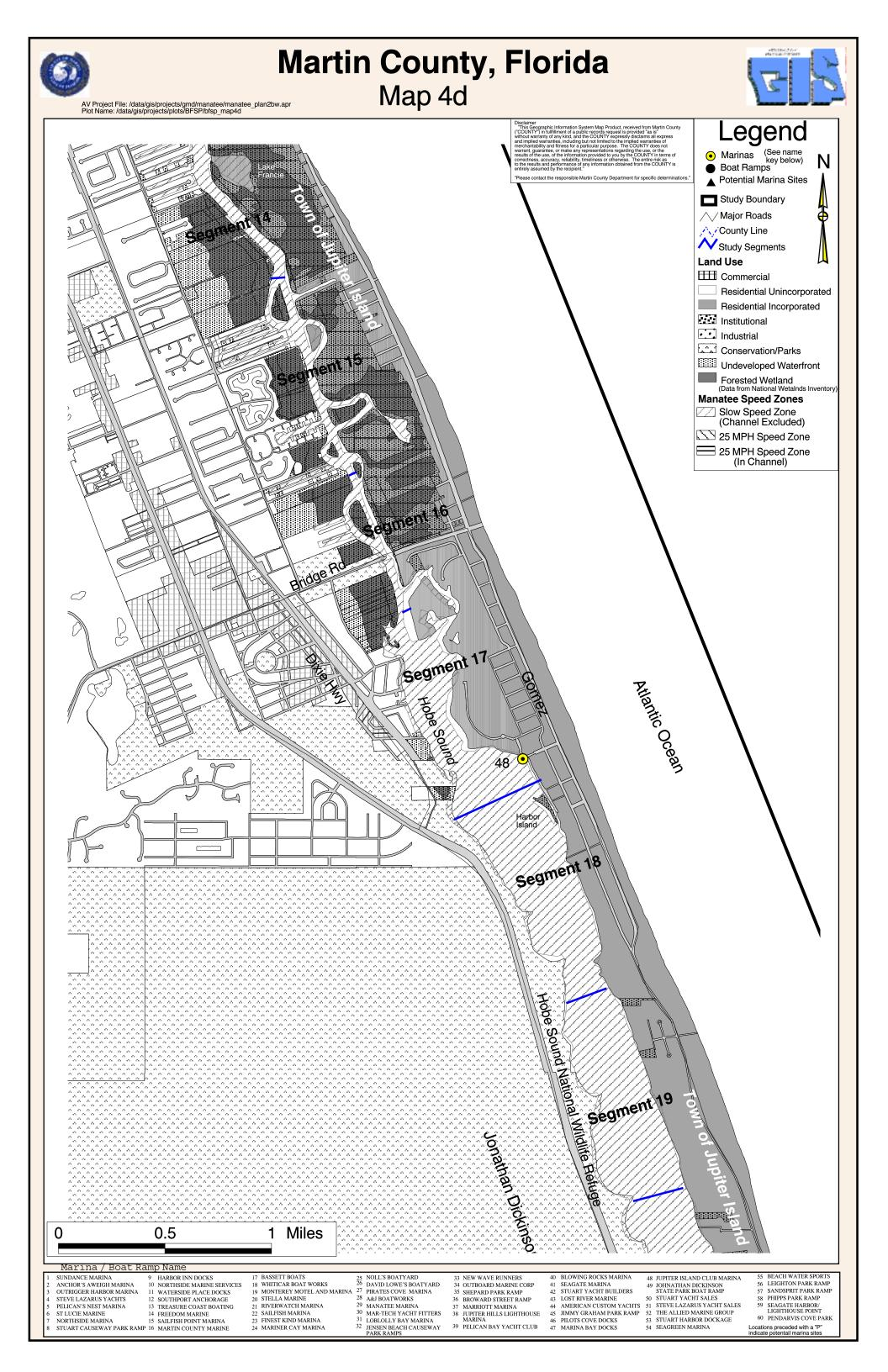
GM Environmental Division

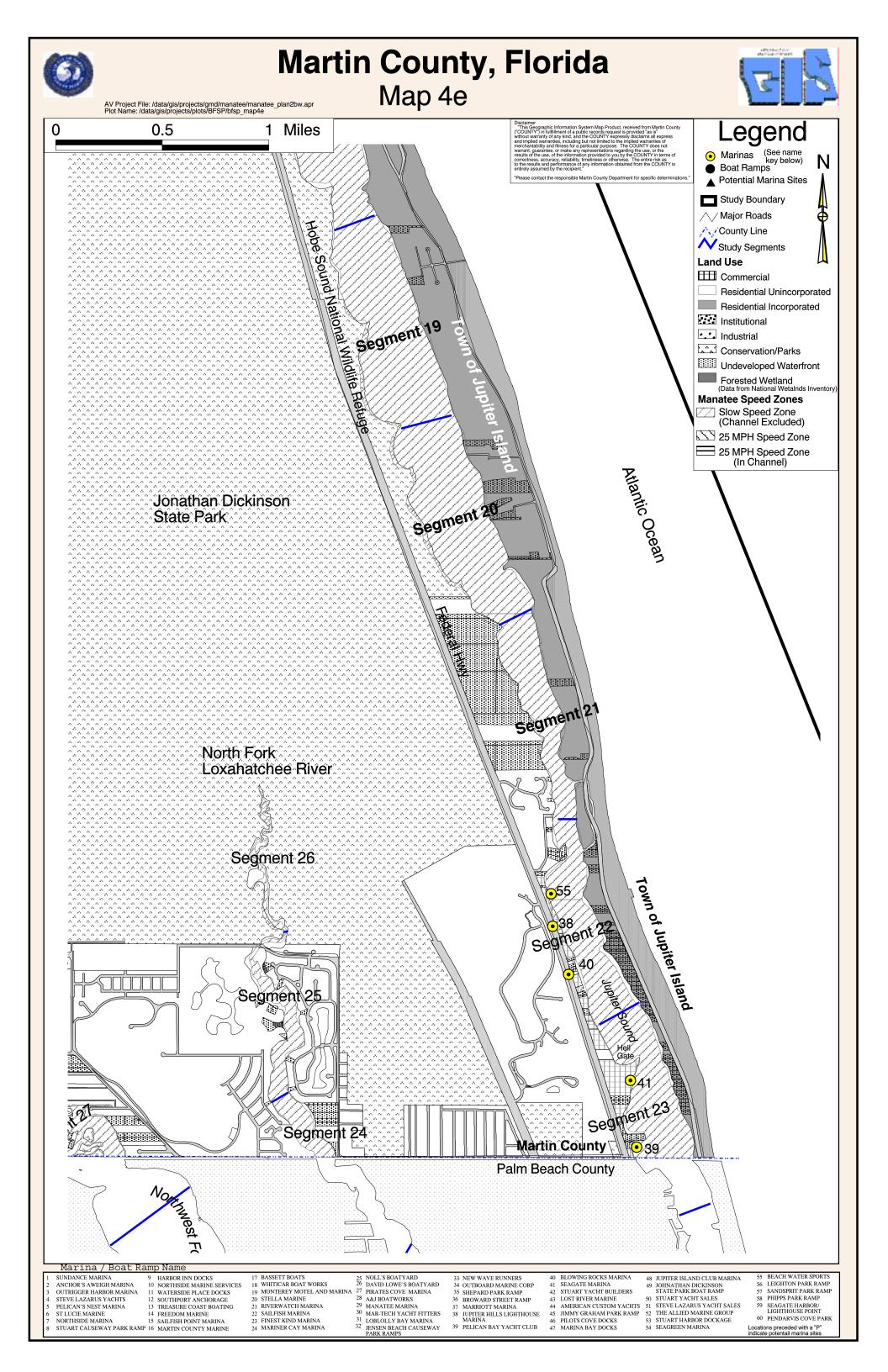


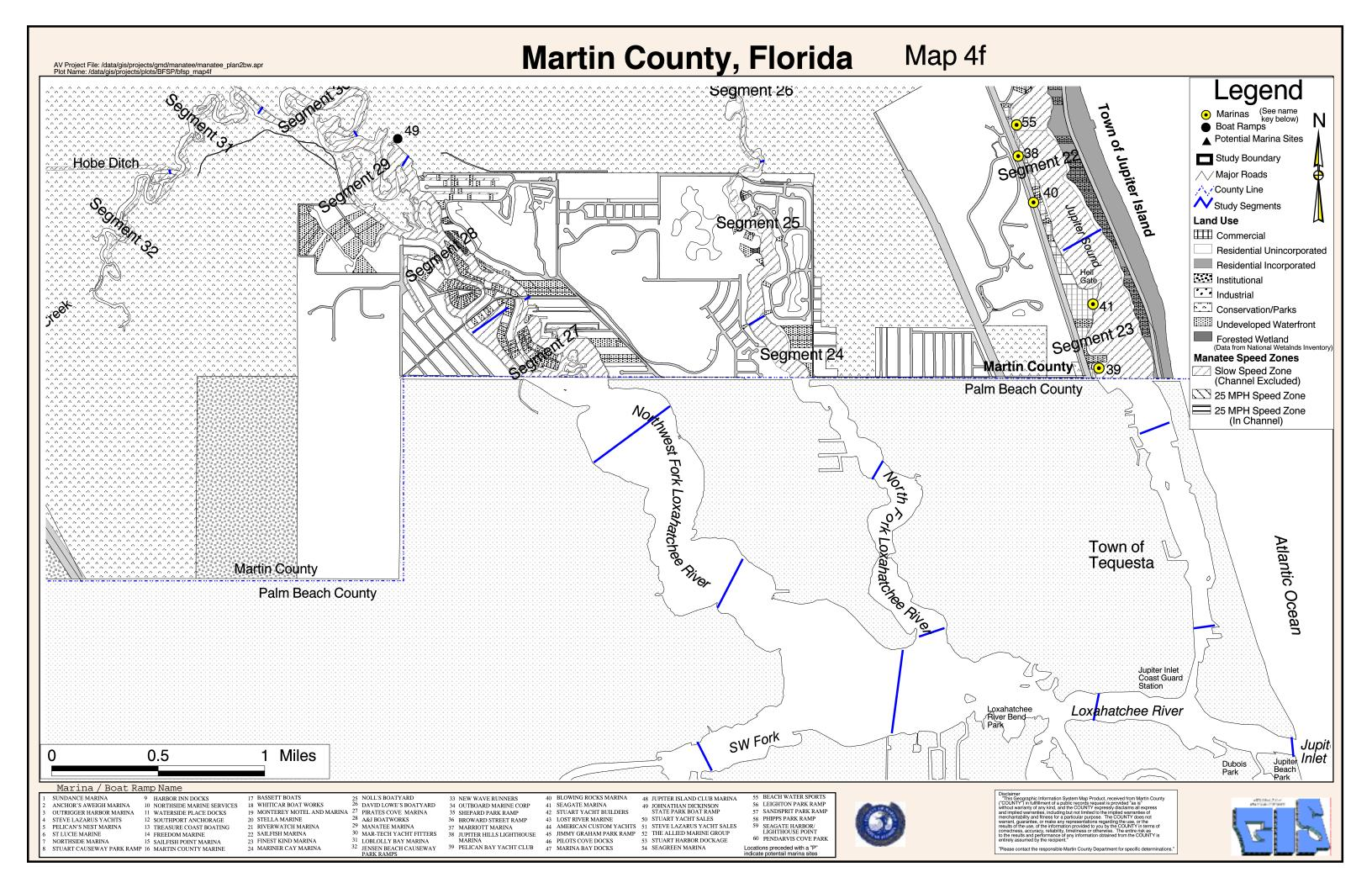


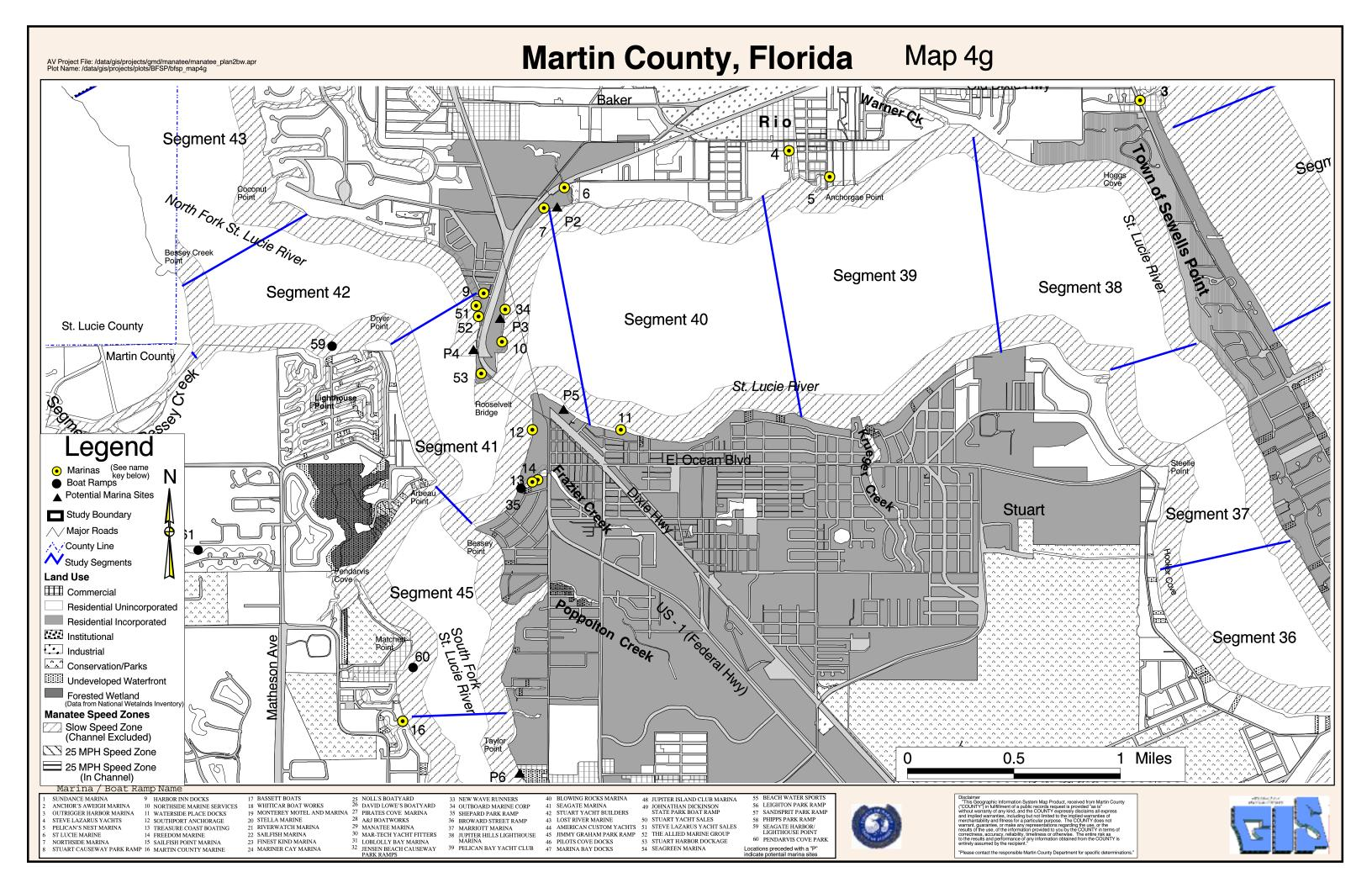


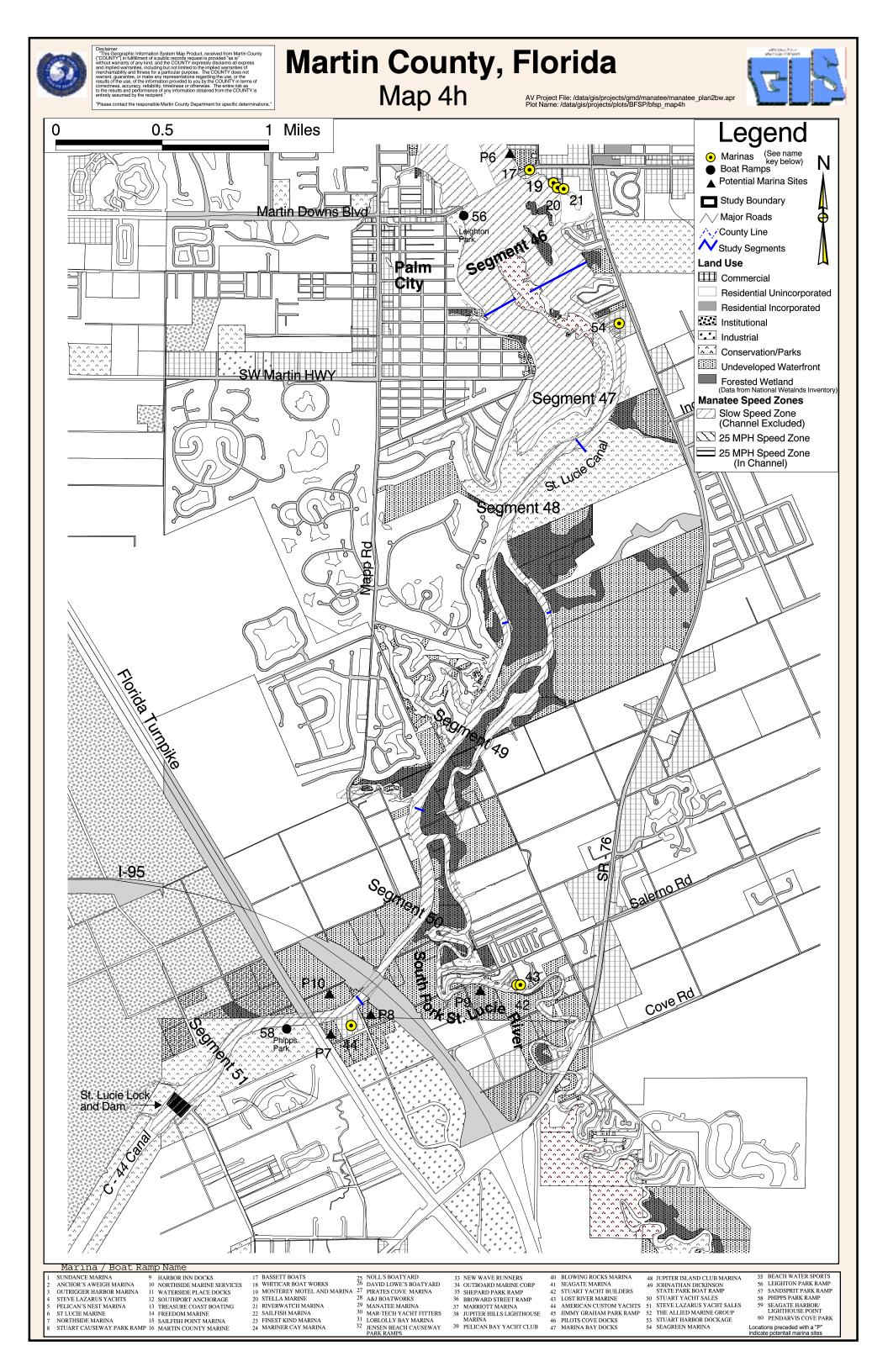
0 0.5 1 Miles			Sesm			
Marina / Boat Ramp Name 1 SUNDANCE MARINA 9 HARBOR INN DOCKS 17 BASSETT BOATS 2 ANCHOR'S AWEIGH MARINA 10 NORTHSIDE MARINA SERVICES 18 WHITICAR BOAT WORK 3 OUTRIGGER HARBOR MARINA 11 WATERSIDE PLACE DOCKS 19 MONTEREY MOTEL ANI 4 STEVE LAZARUS YACHTS 12 SOUTHPORT ANCHORAGE 20 STELLA MARINA 5 PELICAR'S NEST MARINA 13 TREASURE COAST BOATING 21 RIVERWATCH MARINA 6 ST LUCIE MARINE 14 TREEDOM MARINA 22 SALLFSH MARINA 7 NORTHSIDE MARINA 15 SALLFSH POINT MARINA 23 FINEST KIND MARINA 8 STUART CAUSEWAY PARK RAMP 16 MARTIN COUNTY MARINE 24 MARINE CAY MARINA	5 26 DAVID LOWE'S BOATYARD 34 01 0 MARINA 27 PIRATES COVE MARINA 35 SF 28 A&J BOATWORKS 36 BF 29 MANATEE MARINA 37 M. 30 MAR-TECH YACHT FITTERS 38 IU 31 LOBLOLLY BAY MARINA M.	DUTBOARD MARINE CORP41HEPARD PARK RAMP42IROWARD STREET RAMP43MARRIOTT MARINA44UPITER HILLS LIGHTHOUSE45MARINA46	SEAGATE MARINA STUART YACHT BUILDERS LOST RIVER MARINE AMERICAN CUSTOM YACHTS JIMMY GRAHAM PARK RAMP PILOTS COVE DOCKS	 JUPITER ISLAND CLUB MARINA JOHNATHAN DICKINSON STATE PARK BOAT RAMP STURTY YACHT SALES STEVE LAZARUS YACHT SALES THE ALLIED MARINE GROUP STURT HARBOR DOCKAGE SEAGREEN MARINA 	55 BEACH WATER SPORTS 56 LEIGHTON PARK RAMP 57 SANDSPRIT PARK RAMP 58 PHIPPS PARK RAMP 59 SEAGATE HARBOR/ LIGHTHOUSE POINT 60 PENDARVIS COVE PARK Locations preceded with a "P" indicate potential marina sites	




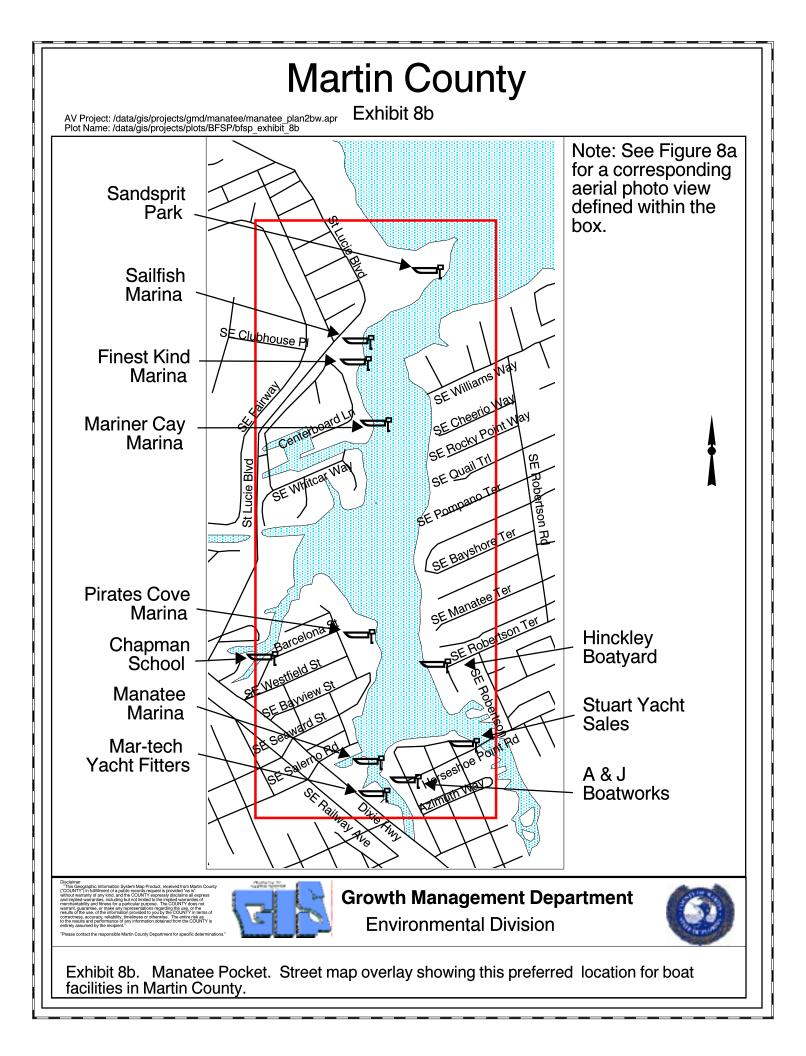


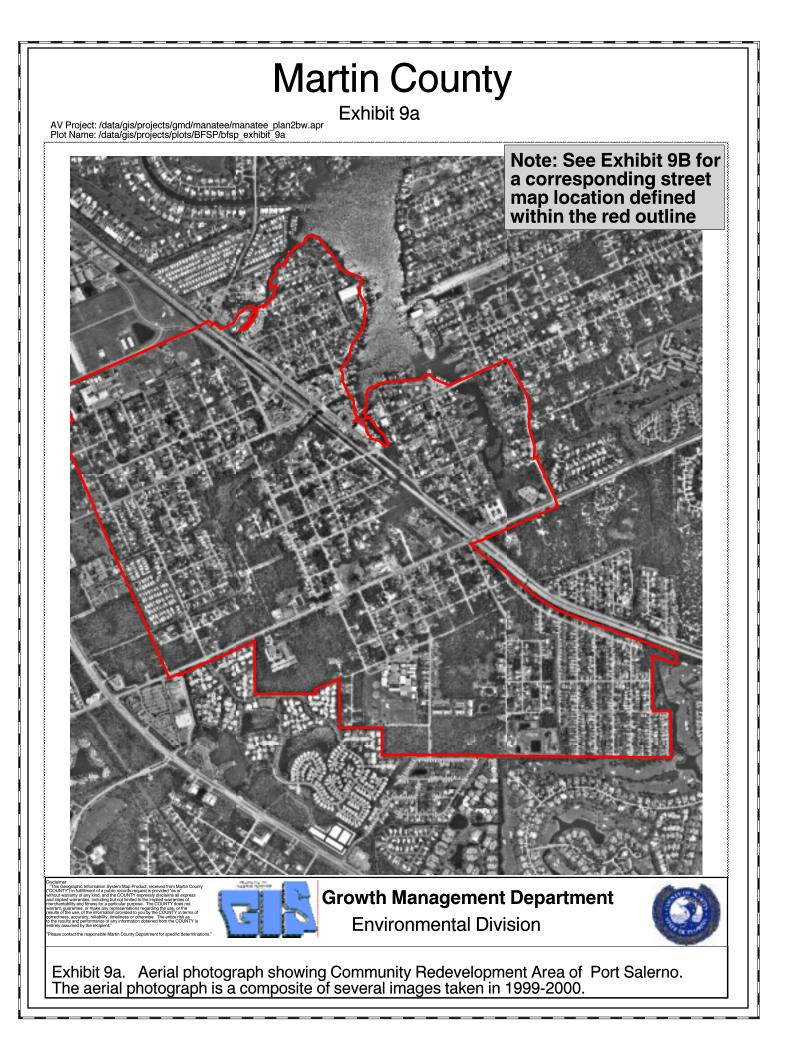


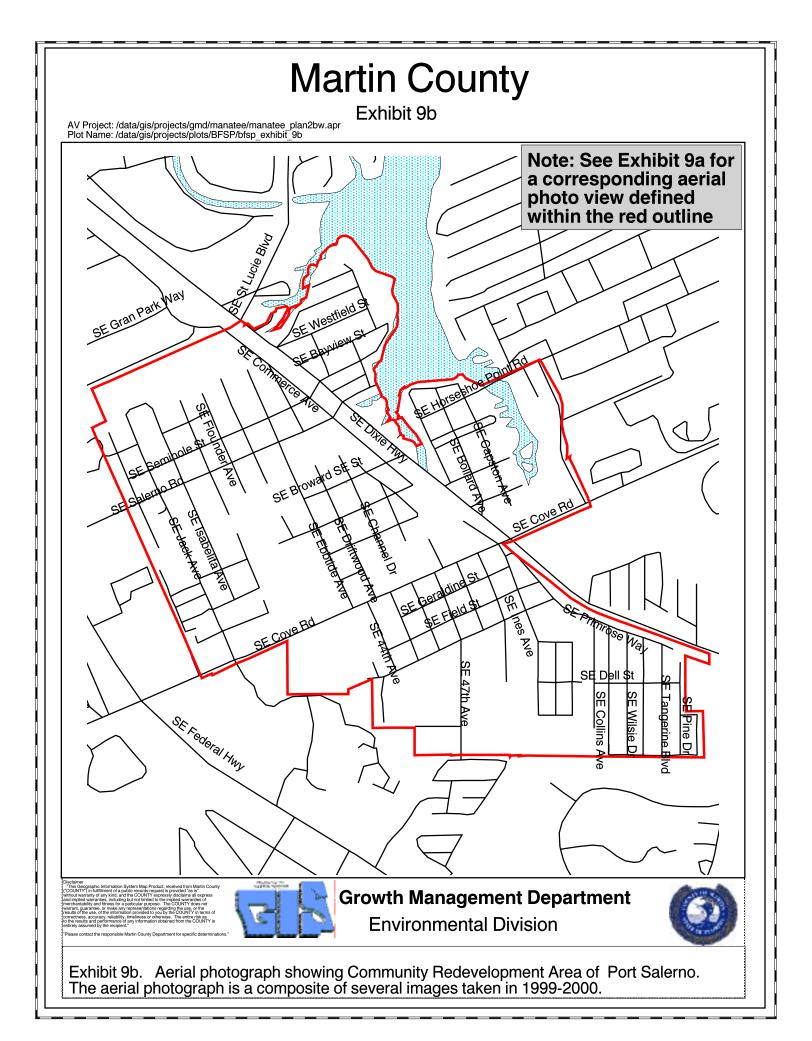




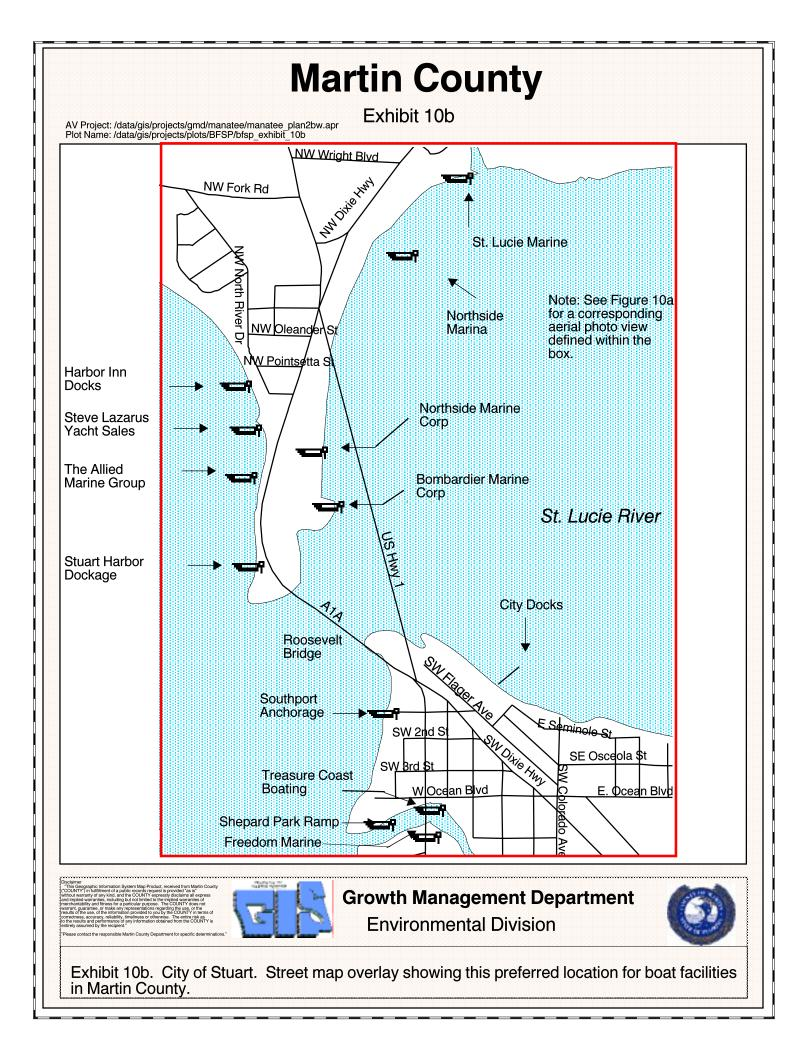














AV Project: /data/gis/projects/gmd/manatee/manatee_plan2bw.apr Plot Name: /data/gis/projects/plots/BFSP/bfsp_exhibit_11a

Exhibit 11a

